

BRIDGE PACKAGE 20

EARLY COORDINATION MEETING June 14, 2023

Purpose

- Provide Information
- Gauge Industry Interest & Competition
- Get Feedback & Answer Questions

Disclaimer

All information provided today is for information only, nonbinding, does not constitute legal or other advice, and does not amend or form part of the Final Request for Proposals (RFP).

Agenda

- Location / Overview
- Scope of Work
- Procurement Type
- Schedule
- Q&A

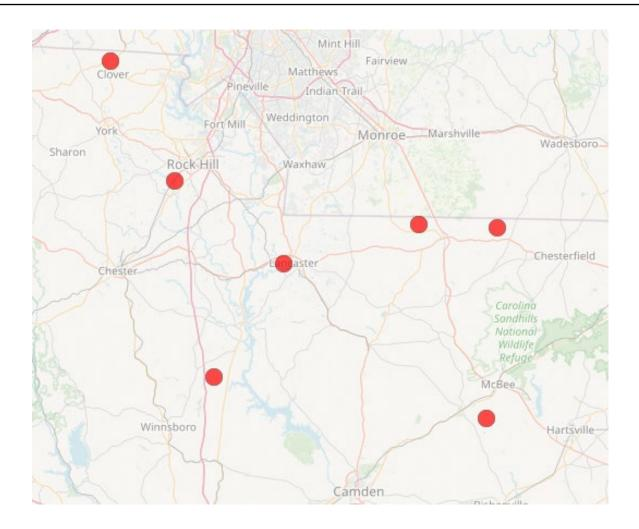
Project Location

Total of 7 bridges located in: Chesterfield: S-130, S-296, S-531

Fairfield: S-20

Lancaster: S-292

York: S-998, S-1086



S-130 over Clay Creek (Closed) Chesterfield County, Asset ID = 3620 (Formerly "Branch of Thompson Creek" in SCDOT Bridge Inventory)



S-296 over Blackwell Mill Stream (Closed) Chesterfield County, Asset ID = 4976 (Formerly "Blackwell Branch" in SCDOT Bridge Inventory)



S-531 over Mangum Branch (Closed) Chesterfield County, Asset ID = 4978 (Formerly "Iris Hills Creek" in SCDOT Bridge Inventory)



S-20 over Hogfork Branch (Closed) Fairfield County, Asset ID = 3647


(Formerly "Branch of Big Wateree Creek" in SCDOT Bridge Inventory)



S-292 over Bear Creek (Posted) Lancaster County, Asset ID = 4157



S-998 over Wildcat Creek (Posted) York County, Asset ID = 5643 (Creek named "Fishing Creek" in Google Maps)



S-1086 over Beaverdam Creek (Posted) York County, Asset ID = 3560



Anticipated Scope of Work

- Demo existing bridge structures
- Build new bridge structures
- Construct roadway approaches for new structures

Roadway

- •Mix of functional classifications within package.
- 10'-12' travel lanes and paved shoulders.
- Low Volume Bridge Criteria (PCDM-11) for 4 of 7 sites
- No bike or pedestrian requirements
- Low potential for DE's or Criteria Variance

Structures

- All sites meet ADT requirement for use of Cored Slab / Box Beam bridge type
- Bridge criteria similar to Package 15 RFP
- Minimum channel spans and minimum bridge lengths will be provided in RFP
- Most will be single-spans

Environmental

- Anticipating PCEs and General Permits for this package.

- T&E fieldwork ongoing
- Concerns for Schweinitz sunflower at 292, 998, & 1086. Surveys to be completed in August.
- Heelsplitter survey complete and determined not a concern and will be documented.
- Assessments for tricolor and northern long eared bats included.
- Wetlands, cultural sites, and HAZMAT fieldwork underway.
- No noise impacts anticipated
- Site Specifics
- S-296 -Some sort of dam under the bridge forcing water behind endbent. In water work considerations.
- S-20 Potential drainage concerns, pipe upsize and associated impacts.

Anticipated Project Information

- Survey
- Hazardous Materials
- Hydrology
- Structures
 - SI&A sheets
 - Existing bridge plans provided to short-listed teams

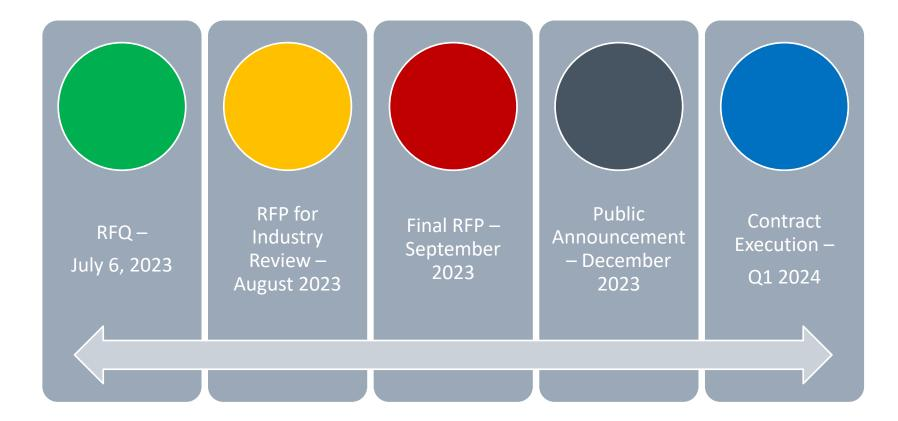
Utilities

- provided to short-listed teams
- Environmental
- Geotech

Anticipated Procurement Type

- Two Phase
- FATC's only (Conceptual ATC meeting prior to first submittal)
- Best Value
- Weighted Criteria Formula
- DBE Goal
- Stipends

Anticipated Project Schedule



Questions/ Discussion



#ProgressisourPriority

Michael E. Pitts, P.E., Assoc. DBIA Alternative Delivery Program Manager
P 803.737.2566 M 803.413.9316 E pittsme@scdot.org
955 Park Street, P.O. Box 191, Columbia, SC 29202-0191
LET 'EM WORK. LET 'EM LIVE.